



LOT 1 - WESTSIDE BUSINESS PARK

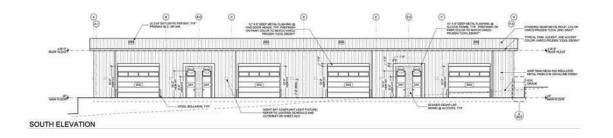
Lisa Tallman | Jamie Firth

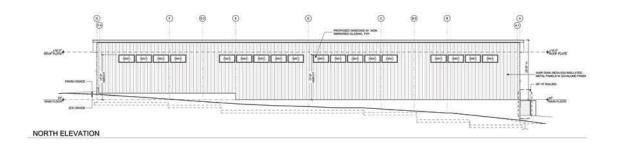
NOW READY FOR TENANT IMPROVEMENTS

6,400 SF 40' X 160' BUILDING ENVELOPE

CALL FOR DETAILS

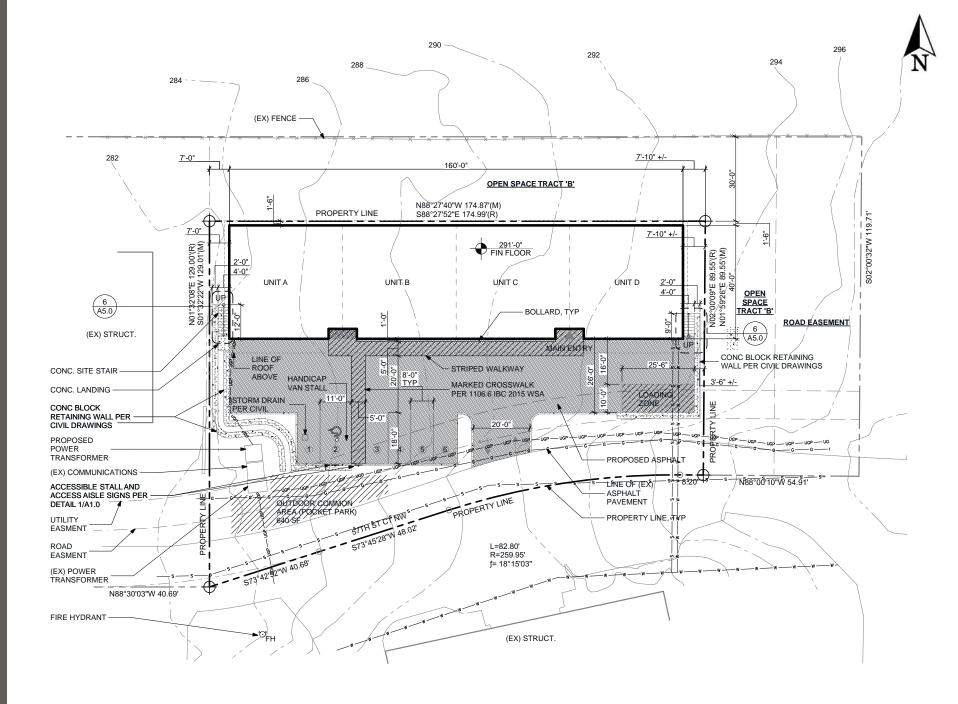
- Desired C-1 Zoning <u>City of Gig Harbor</u>
- Ceiling: 19' to 22'
- Sprinklered
- · Steel Building Frame
- Skylights





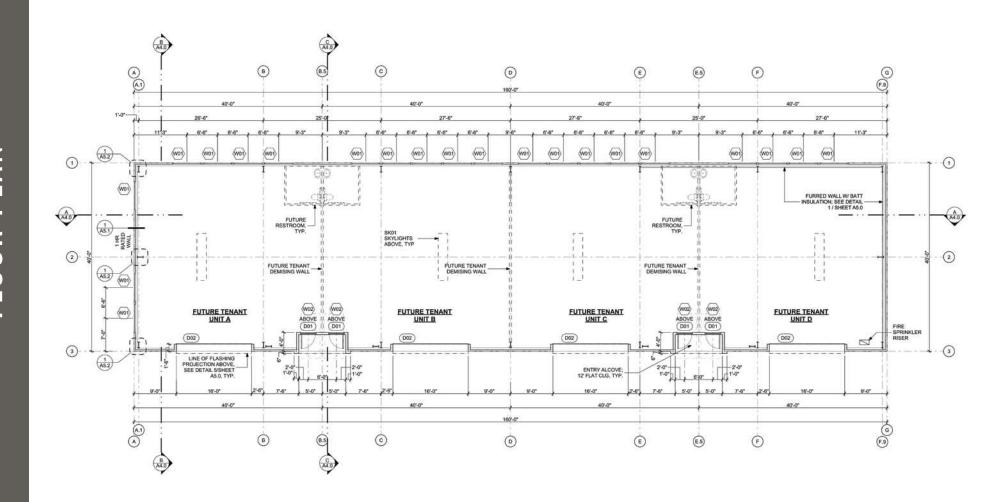














Burley Lisabeula Park Maplewood 360 Park Gateway Park Purdy 5 mi Radius (302) Wauna Canterwood 16 Minter Sunrise 3 mi RadiusBeach Park Sehmel Homestead Park Tahlequah Rosedale 1 m@Raditusr Raft Island Brov Shore Acres Kopachuck Lig State Park Artondale Ruston coma De Molay ature Preserve (16) Cromwell Iniversity of Puget Sound WEST END Wollochet CENTRAL TACOMA ox Island Fircrest University Place Fox Island McNeil Island McNeil Island SOUTH TACOMA

DEMOGRAPHICS

POPULATION

Mile 1	Mile 3	Mile 5
7,349	26,902	81,903

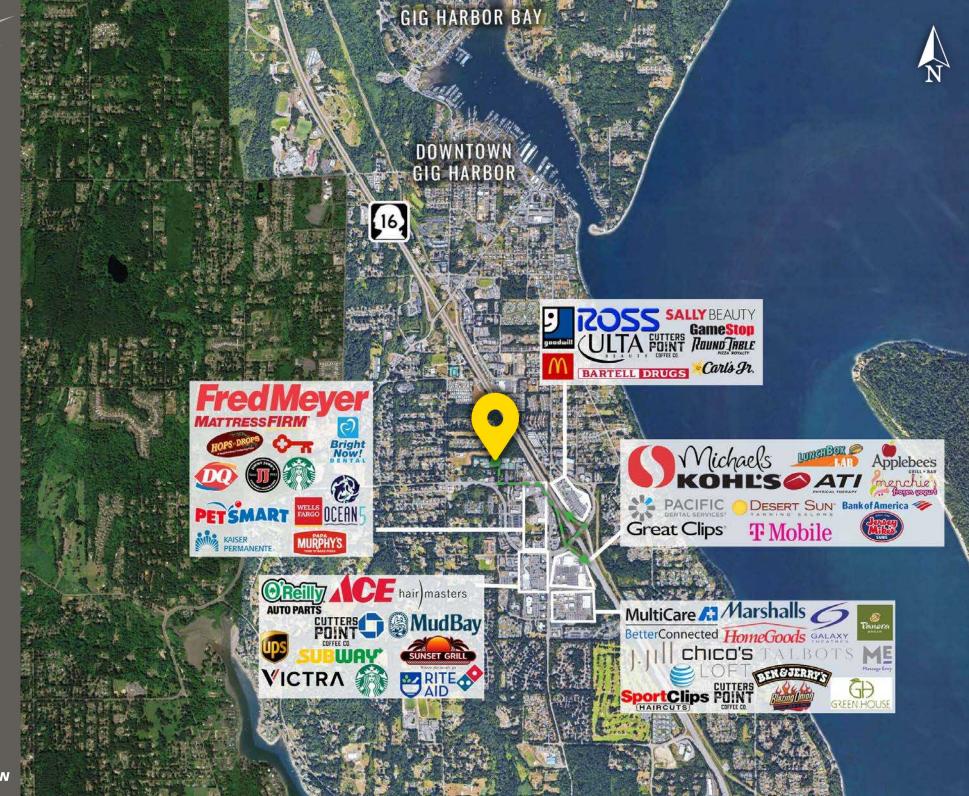
AVERAGE HH INCOME

Mile 1	Mile 3	Mile 5
\$153,276	\$170,276	\$170,369

DAYTIME POPULATION

Mile 1	Mile 3	Mile 5
7,804	21,078	50,807











GIG HARBOR, WA is both a bay on the Puget Sound and a harbor town that has been named one of the Smithsonian Magazines Top Five Small Towns for culture, heritage and charm. Its unique location, close to metropolitan centers, yet positioned on a quiet, beautiful and historic peninsula - provides visitors and residents with excellent site-seeing, history, culture, dining, shopping and more.



