EVERETT RESTUARANT

1629 Center Road, Everett, WA 98204

CENTURY 21 COMMERCIAL.

Floyd Taylor, Commercial Broker

Century 21 North Homes Realty, Commercial 2062762096 License: 78739 floyd.taylor5@gmail.com

CENTURY 21 COMMERCIAL



Property Info & Disclaimer



Property Photos



Aerial & Location Report



3

10



Resume/Bio

Property Description

Demographic Analysis

CENTURY 21 Commercial®, the CENTURY 21 Commercial Logo and C21 Commercial® are registered service marks owned by Century 21 Real Estate LLC. Century 21 Real Estate LLC fully supports the principles of the Fair Housing Act and Equal Opportunity Act. Each office is independently owned and operated.

©Copyright 2011-2023 CRE Tech, Inc. All Rights Reserved.

EVERETT RESTUARANT



EVERETT RESTUARANT

PROPERTY INFORMATION

PURCHASE PRICE *\$2,750,000*

PROPERTY ADDRESS 1629 Center Road Everett, WA 98204

YEAR BUILT 1980/2015

PROPERTY SIZE

57,662 Sq. Ft.

LAND SIZE 1.31 Acres

CENTURY 21 Commercial®, the CENTURY 21 Commercial Logo and C21 Commercial® are registered service marks owned by Century 21 Real Estate LLC. Century 21 Real Estate LLC fully supports the principles of the Fair Housing Act and Equal Opportunity Act. Each office is independently owned and operated.

1629 Center Road Everett, WA 98204

Company Disclaimer

This information has been obtained from sources believed reliable. We have not verified it and make no guarantee, warranty or representation about it. Any projections, opinions, assumptions or estimates used are for example only and do not represent the current or future performance of the property. You and your advisors should conduct a careful, independent investigation of the property to determine to your satisfaction the suitability of the property for your needs. Photos herein are the property of their respective owners and use of these images without the express written consent of the owner is prohibited.



PROPERTY INFORMATION Page : 3

PROPERTY OVERVIEW

Prime Location, Highway 99 near Paine Field Airport & Boeing, is an ideal spot for redevelopment. With over 35,000 cars passing the location daily, it is a prime spot for businesses to capitalize on the high traffic. The area is surrounded by a variety of amenities, including restaurants, shopping centers, and entertainment venues. Additionally, the proximity to Paine Field Airport and Boeing make it an ideal spot for businesses that cater to travelers and aviation enthusiasts. The area is also close to major highways and public transportation, making it easily accessible for customers.



1629 Center Road, Everett, WA 98204

CENTURY 21 Commercial®, the CENTURY 21 Commercial Logo and C21 Commercial® are registered service marks owned by Century 21 Real Estate LLC. Century 21 Real Estate LLC fully supports the principles of the Fair Housing Act and Equal Opportunity Act. Each office is independently owned and operated.

CENTURY 21 COMMERCIAL

PROPERTY DESCRIPTION Page : 4

PROPERTY DETAILS

The city of Everett, Washington is a bustling hub of activity, and the recent redevelopment of the area around Boeing and Paine Field Airport is a testament to that. With over 35,000 cars passing through the area each day, the potential for restaurants and apartments/condos is immense.

The city of Everett has seen a surge in development in recent years, with new restaurants, shops, and businesses popping up all over the area. The redevelopment of the area around Boeing and Paine Field Airport has been particularly impressive, with new restaurants and apartments/condos being built to accommodate the influx of people. The area is now home to a variety of different restaurants, ranging from fast food to fine dining. There are also several apartment complexes and condos that have been built in the area, providing residents with a variety of housing options.

The redevelopment of the area around Boeing and Paine Field Airport has been beneficial for both businesses and residents alike. For businesses, it has provided them with an opportunity to expand their operations and reach more customers. For residents, it has provided them with more housing options and access to amenities such as restaurants and shops. The area is also conveniently located near major highways, making it easy for people to get around.

The redevelopment of the area around Boeing and Paine Field Airport has been a great success for the city of Everett. It has provided businesses with an opportunity to expand their operations and reach more customers, while providing residents with more housing options and access to amenities such as restaurants and shops. With over 35,000 cars passing through the area each day, the potential for restaurants and apartments/condos is immense. The city of Everett is sure to continue to benefit from this redevelopment for years to come.

CENTURY 21 Commercial®, the CENTURY 21 Commercial Logo and C21 Commercial® are registered service marks owned by Century 21 Real Estate LLC. Century 21 Real Estate LLC fully supports the principles of the Fair Housing Act and Equal Opportunity Act. Each office is independently owned and operated.



PROPERTY DETAILS Page | 5



EVERETT RESTUARANT

1629 Center Road, Everett, WA 98204

CENTURY 21 Commercial®, the CENTURY 21 Commercial Logo and C21 Commercial® are registered service marks owned by Century 21 Real Estate LLC. Century 21 Real Estate LLC fully supports the principles of the Fair Housing Act and Equal Opportunity Act. Each office is independently owned and operated.

©Copyright 2011-2023 CRE Tech, Inc. All Rights Reserved.

CENTURY 21 COMMERCIAL



EVERETT RESTUARANT

1629 Center Road, Everett, WA 98204

CENTURY 21 Commercial®, the CENTURY 21 Commercial Logo and C21 Commercial® are registered service marks owned by Century 21 Real Estate LLC. Century 21 Real Estate LLC fully supports the principles of the Fair Housing Act and Equal Opportunity Act. Each office is independently owned and operated.

©Copyright 2011-2023 CRE Tech, Inc. All Rights Reserved.

CENTURY 21 COMMERCIAL



EVERETT RESTUARANT

1629 Center Road, Everett, WA 98204

CENTURY 21 Commercial®, the CENTURY 21 Commercial Logo and C21 Commercial® are registered service marks owned by Century 21 Real Estate LLC. Century 21 Real Estate LLC fully supports the principles of the Fair Housing Act and Equal Opportunity Act. Each office is independently owned and operated.

©Copyright 2011-2023 CRE Tech, Inc. All Rights Reserved.

CENTURY 21 COMMERCIAL



EVERETT RESTUARANT

1629 Center Road, Everett, WA 98204

CENTURY 21 Commercial®, the CENTURY 21 Commercial Logo and C21 Commercial® are registered service marks owned by Century 21 Real Estate LLC. Century 21 Real Estate LLC fully supports the principles of the Fair Housing Act and Equal Opportunity Act. Each office is independently owned and operated.

©Copyright 2011-2023 CRE Tech, Inc. All Rights Reserved.





EVERETT RESTUARANT

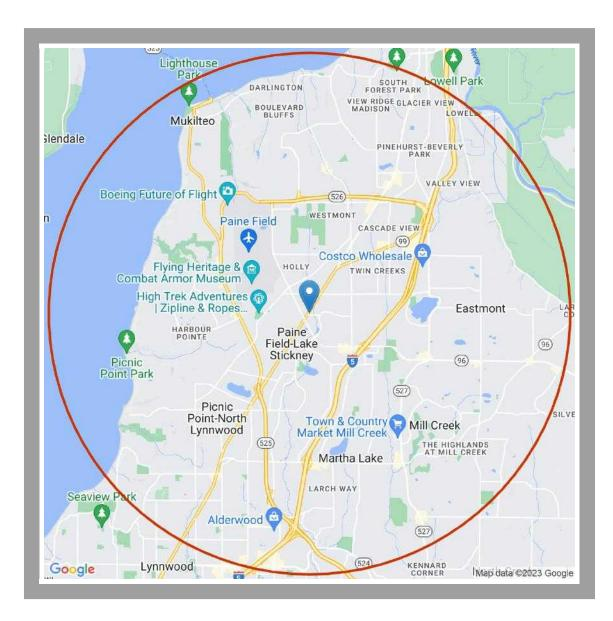
1629 Center Road, Everett, WA 98204

CENTURY 21 Commercial®, the CENTURY 21 Commercial Logo and C21 Commercial® are registered service marks owned by Century 21 Real Estate LLC. Century 21 Real Estate LLC fully supports the principles of the Fair Housing Act and Equal Opportunity Act. Each office is independently owned and operated.

©Copyright 2011-2023 CRE Tech, Inc. All Rights Reserved.

CENTURY 21 COMMERCIAL.

LOCATION/STUDY AREA MAP (RING: 5 MILE RADIUS)



EVERETT RESTUARANT

1629 Center Road, Everett, WA, 98204

CENTURY 21 Commercial®, the CENTURY 21 Commercial Logo and C21 Commercial® are registered service marks owned by Century 21 Real Estate LLC. Century 21 Real Estate LLC fully supports the principles of the Fair Housing Act and Equal Opportunity Act. Each office is independently owned and operated.

©Copyright 2011-2023 CRE Tech, Inc. All Rights Reserved.

CENTURY 21 COMMERCIAL

HOUSING PROFILE (RING: 5 MILE RADIUS)

Population			Househol				
2010 Total Population	254,021			an Household I			\$100,85
2020 Total Population	299,365			an Household 1	ncome		\$113,14
2023 Total Population	308,518		2023-2028	Annual Rate			2.339
2028 Total Population	318,719						
2023-2028 Annual Rate	0.65%						
		Censu	s 2010	20	23	20	028
Housing Units by Occupancy Sta	atus and Tenure	Number	Percent	Number	Percent	Number	Percen
Total Housing Units		102,626	100.0%	120,114	100.0%	123,925	100.0%
Occupied		96,964	94.5%	115,583	96.2%	119,743	96.6%
Owner		58,370	56.9%	70,178	58.4%	74,002	59.7%
Renter		38,594	37.6%	45,405	37.8%	45,741	36.9%
Vacant		5,662	5.5%	4,531	3.8%	4,182	3.4%
				20	23	20	028
Owner Occupied Housing Units	by Value			Number	Percent	Number	Percen
Total				70,177	100.0%	74,001	100.09
<\$50,000				1,172	1.7%	418	0.69
\$50,000-\$99,999				1,334	1.9%	367	0.5%
\$100,000-\$149,999				692	1.0%	97	0.19
\$150,000-\$199,999				880	1.3%	59	0.19
\$200,000-\$249,999				989	1.4%	189	0.39
\$250,000-\$299,999				858	1.2%	302	0.49
\$300,000-\$399,999				4,251	6.1%	2,756	3.79
\$400,000-\$499,999				8,799	12.5%	5,982	8.19
\$500,000-\$749,999				32,051	45.7%	28,971	39.1%
\$750,000-\$999,999				13,998	19.9%	22,399	30.39
\$1,000,000-\$1,499,999				3,962	5.6%	9,959	13.5%
\$1,500,000-\$1,999,999				607	0.9%	1,507	2.09
\$2,000,000+				584	0.8%	995	1.39
Median Value				\$625,686		\$731,529	
Average Value				\$653,841		\$795,574	
Average value				\$035,041		\$755,574	
Census 2010 Housing Units					Number		Percen
Total					1	02,626	100.09
In Urbanized Areas					1	02,600	100.09
In Urban Clusters						0	0.09
Rural Housing Units						26	0.09

Data Note: Persons of Hispanic Origin may be of any race. Source: Esri forecasts for 2023 and 2028. U.S. Census Bureau 2010 decennial Census data converted by Esri into 2020 geography.

EVERETT RESTUARANT

1629 Center Road, Everett, WA, 98204

CENTURY 21 Commercial®, the CENTURY 21 Commercial Logo and C21 Commercial® are registered service marks owned by Century 21 Real Estate LLC. Century 21 Real Estate LLC fully supports the principles of the Fair Housing Act and Equal Opportunity Act. Each office is independently owned and operated.

©Copyright 2011-2023 CRE Tech, Inc. All Rights Reserved.

CENTURY 21 COMMERCIAL. HOUSING PROFILE (RING: 5 MILE RADIUS) Page | 12

HOUSING PROFILE (RING: 5 MILE RADIUS)

Census 2010 Owner Occupied Housing Units by Mortgage Statu	5	Number	Perce
Total		58,370	100.0
Owned with a Mortgage/Loan		48,205	82.6
Owned Free and Clear		10,165	17.4
Census 2010 Vacant Housing Units by Status			
		Number	Perce
Total		5,665	100.0
For Rent		2,544	44.9
Rented- Not Occupied		156	2.8
For Sale Only		1,470	25.9
Sold - Not Occupied		215	3.8
Seasonal/Recreational/Occasional Use		339	6.0
For Migrant Workers		0	0.0
Other Vacant		941	16.6
Census 2010 Occupied Housing Units by Age of Householder an	d Home Ownership		
			Occupied Units
	Occupied Units	Number	% of Occupie
Total	96,966	58,371	60.2
15-24	5,106	623	12.2
25-34	18,217	7,228	39.7
35-44	19,965	11,917	59.7
45-54	22,226	15,271	68.7
55-64	16,574	12,473	75.3
65-74	8,275	6,475	78.2
75-84	4,498	3,261	72.5
85+	2,105	1,123	53.3
Census 2010 Occupied Housing Units by Race/Ethnicity of House			
· · · · · · · · · · · · · · · · · · ·	Occupied Units	Number	% of Occupie
Total	Occupied Units 96,963	Number 58,369	% of Occupie 60.2
Total White Alone	Occupied Units 96,963 74,735	Number 58,369 46,492	% of Occupie 60.2 62.2
Total White Alone Black/African American Alone	Occupied Units 96,963	Number 58,369 46,492 1,334	% of Occupie 60.2 62.2 37.5
Total White Alone Black/African American Alone American Indian/Alaska Native	Occupied Units 96,963 74,735 3,557 818	Number 58,369 46,492 1,334 329	% of Occupie 60.2 62.2 37.5 40.2
Total White Alone Black/African American Alone American Indian/Alaska Native Asian Alone	Occupied Units 96,963 74,735 3,557 818 11,285	Number 58,369 46,492 1,334	% of Occupie 60.2 62.2 37.5 40.2 69.4
Total White Alone Black/African American Alone American Indian/Alaska Native	Occupied Units 96,963 74,735 3,557 818	Number 58,369 46,492 1,334 329	% of Occupie 60.2 62.2 37.5 40.2 69.4
Total White Alone Black/African American Alone American Indian/Alaska Native Asian Alone	Occupied Units 96,963 74,735 3,557 818 11,285	Number 58,369 46,492 1,334 329 7,827	% of Occupie 60.2 62.2 37.5 40.2 69.4 41.7
Total White Alone Black/African American Alone American Indian/Alaska Native Asian Alone Pacific Islander Alone	Occupied Units 96,963 74,735 3,557 818 11,285 410	Number 58,369 46,492 1,334 329 7,827 171	% of Occupie 60.2 62.2 37.5 40.2 69.4 41.7 27.8
Total White Alone Black/African American Alone American Indian/Alaska Native Asian Alone Pacific Islander Alone Other Race Alone	Occupied Units 96,963 74,735 3,557 818 11,285 410 3,213	Number 58,369 46,492 1,334 329 7,827 171 894	% of Occupie 60.2 62.2 37.5 40.2 69.4 41.7 27.8 44.9
Total White Alone Black/African American Alone American Indian/Alaska Native Asian Alone Pacific Islander Alone Other Race Alone Two or More Races Hispanic Origin	Occupied Units 96,963 74,735 3,557 818 11,285 410 3,213 2,945 7,344	Number 58,369 46,492 1,334 329 7,827 7,827 171 894 1,322	% of Occupie 60.2 62.2 37.5 40.2 69.4 41.7 27.8 44.9
Total White Alone Black/African American Alone American Indian/Alaska Native Asian Alone Pacific Islander Alone Other Race Alone Two or More Races	Occupied Units 96,963 74,735 3,557 818 11,285 410 3,213 2,945 7,344	Number 58,369 46,492 1,334 329 7,827 171 894 1,322 2,473	% of Occupie 60.2 62.2 37.5 40.2 69.4 41.7 27.8 44.9 33.7
Total White Alone Black/African American Alone American Indian/Alaska Native Asian Alone Pacific Islander Alone Other Race Alone Two or More Races Hispanic Origin	Occupied Units 96,963 74,735 3,557 818 11,285 410 3,213 2,945 7,344	Number 58,369 46,492 1,334 329 7,827 171 894 1,322 2,473 Owner 6	% of Occupie 60.2 62.2 37.5 40.2 69.4 41.7 27.8 44.9 33.7 Occupied Units
Total White Alone Black/African American Alone American Indian/Alaska Native Asian Alone Pacific Islander Alone Other Race Alone Two or More Races Hispanic Origin Census 2010 Occupied Housing Units by Size and Home Owners	Occupied Units 96,963 74,735 3,557 818 11,285 410 3,213 2,945 7,344 ship Occupied Units	Number 58,369 46,492 1,334 329 7,827 171 894 1,322 2,473 Owner Number	% of Occupie 60.2 62.2 37.5 40.2 69.4 41.7 27.8 44.9 33.7 Occupied Units % of Occupie
Total White Alone Black/African American Alone American Indian/Alaska Native Asian Alone Pacific Islander Alone Other Race Alone Two or More Races Hispanic Origin Census 2010 Occupied Housing Units by Size and Home Owners Total	Occupied Units 96,963 74,735 3,557 818 11,285 410 3,213 2,945 7,344 ship Occupied Units 96,963	Number 58,369 46,492 1,334 329 7,827 171 894 1,322 2,473 0wner Number 58,369	% of Occupie 60.2 62.2 37.5 40.2 69.4 41.7 27.8 44.9 33.7 Occupied Units % of Occupie 60.2
Total White Alone Black/African American Alone American Indian/Alaska Native Asian Alone Pacific Islander Alone Other Race Alone Other Race Alone Two or More Races Hispanic Origin Census 2010 Occupied Housing Units by Size and Home Owners Total 1-Person	Occupied Units 96,963 74,735 3,557 818 11,285 410 3,213 2,945 7,344 ship Occupied Units 96,963 24,615	Number 58,369 46,492 1,334 329 7,827 171 894 1,322 2,473 Owner Number 58,369 11,785	% of Occupie 60.2 62.2 37.5 40.2 69.4 41.7 27.8 44.9 33.7 Occupied Units % of Occupie 60.2 47.9
Total White Alone Black/African American Alone American Indian/Alaska Native Asian Alone Pacific Islander Alone Other Race Alone Other Race Alone Two or More Races Hispanic Origin Census 2010 Occupied Housing Units by Size and Home Owners Total 1-Person 2-Person	Occupied Units 96,963 74,735 3,557 818 11,285 410 3,213 2,945 7,344 ship Occupied Units 96,963 24,615 31,310	Number 58,369 46,492 1,334 329 7,827 171 894 1,322 2,473 Owner 8,369 11,785 20,378	% of Occupie 60.2 62.2 37.5 40.2 69.4 41.7 27.8 44.9 33.7 Occupied Units % of Occupie 60.2 47.9 65.1
Total White Alone Black/African American Alone American Indian/Alaska Native Asian Alone Pacific Islander Alone Other Race Alone Two or More Races Hispanic Origin Census 2010 Occupied Housing Units by Size and Home Owners Total 1-Person 2-Person 3-Person	Occupied Units 96,963 74,735 3,557 818 11,285 410 3,213 2,945 7,344 ship Occupied Units 96,963 24,615 31,310 16,527	Number 58,369 46,492 1,334 329 7,827 171 894 1,322 2,473 0wner Number 58,369 11,785 20,378 10,298	% of Occupie 60.2 62.2 37.5 40.2 69.4 41.7 27.8 44.9 33.7 Occupied Units % of Occupie 60.2 47.9 65.1 62.3
Total White Alone Black/African American Alone American Indian/Alaska Native Asian Alone Pacific Islander Alone Other Race Alone Two or More Races Hispanic Origin Census 2010 Occupied Housing Units by Size and Home Owners Total 1-Person 2-Person 3-Person 4-Person	Occupied Units 96,963 74,735 3,557 818 11,285 410 3,213 2,945 7,344 ship Occupied Units 96,963 24,615 31,310 16,527 14,356	Number 58,369 46,492 1,334 329 7,827 171 894 1,322 2,473 0wner 58,369 11,785 20,378 10,298 9,714	% of Occupie 60.2 62.2 37.5 40.2 69.4 41.7 27.8 44.9 33.7 Occupied Units % of Occupie 60.2 47.9 65.1 62.3 62.3 67.7
Total White Alone Black/African American Alone American Indian/Alaska Native Asian Alone Pacific Islander Alone Other Race Alone Two or More Races Hispanic Origin Census 2010 Occupied Housing Units by Size and Home Owners Total 1-Person 2-Person 3-Person	Occupied Units 96,963 74,735 3,557 818 11,285 410 3,213 2,945 7,344 ship Occupied Units 96,963 24,615 31,310 16,527	Number 58,369 46,492 1,334 329 7,827 171 894 1,322 2,473 0wner Number 58,369 11,785 20,378 10,298	% of Occupie 60.2 62.2 37.5 40.2 69.4 41.7 27.8 44.9 33.7 Occupied Units % of Occupie 60.2 47.9 65.1 62.3 62.3 67.7
Total White Alone Black/African American Alone American Indian/Alaska Native Asian Alone Pacific Islander Alone Other Race Alone Two or More Races Hispanic Origin Census 2010 Occupied Housing Units by Size and Home Owners Total 1-Person 2-Person 3-Person 4-Person	Occupied Units 96,963 74,735 3,557 818 11,285 410 3,213 2,945 7,344 ship Occupied Units 96,963 24,615 31,310 16,527 14,356	Number 58,369 46,492 1,334 329 7,827 171 894 1,322 2,473 0wner 58,369 11,785 20,378 10,298 9,714	% of Occupie 60.2 62.2 37.5 40.2 69.4 41.7 27.8 44.9 33.7 Occupied Units % of Occupie 60.2 47.9 65.1 62.3 67.7 62.4
Total White Alone Black/African American Alone American Indian/Alaska Native Asian Alone Pacific Islander Alone Other Race Alone Two or More Races Hispanic Origin Census 2010 Occupied Housing Units by Size and Home Owners Total 1-Person 2-Person 3-Person 4-Person 5-Person	Occupied Units 96,963 74,735 3,557 818 11,285 410 3,213 2,945 7,344 ship Occupied Units 96,963 24,615 31,310 16,527 14,356 6,014	Number 58,369 46,492 1,334 329 7,827 171 894 1,322 2,473 0wner 8,369 11,785 20,378 10,298 9,714 3,755	% of Occupie 60.2 62.2 37.5 40.2 69.4 41.7 27.8 44.9 33.7 Occupied Units % of Occupie 60.2 47.9 65.1 62.3 65.1 62.3 67.7 62.4 60.6
Total White Alone Black/African American Alone American Indian/Alaska Native Asian Alone Pacific Islander Alone Other Race Alone Two or More Races Hispanic Origin Census 2010 Occupied Housing Units by Size and Home Owners Total 1-Person 2-Person 3-Person 3-Person 5-Person 6-Person 7+ Person	Occupied Units 96,963 74,735 3,557 818 11,285 410 3,213 2,945 7,344 ship Occupied Units 96,963 24,615 31,310 16,527 14,356 6,014 2,387	Number 58,369 46,492 1,334 329 7,827 171 894 1,322 2,473 2,473 0wner 88,369 11,785 20,378 10,298 9,714 3,755 1,446	% of Occupie 60.2 62.2 37.5 40.2 69.4 41.7 27.8 44.9 33.7 Occupied Units % of Occupie 60.2 47.9 65.1 62.3 65.1 62.3 67.7 62.4 60.6
Total White Alone Black/African American Alone American Indian/Alaska Native Asian Alone Pacific Islander Alone Other Race Alone Other Race Alone Two or More Races Hispanic Origin Census 2010 Occupied Housing Units by Size and Home Owners Total 1-Person 2-Person 3-Person 5-Person 6-Person 7+ Person 2023 Housing Affordability	Occupied Units 96,963 74,735 3,557 818 11,285 410 3,213 2,945 7,344 thip Occupied Units 96,963 24,615 31,310 16,527 14,356 6,014 2,387 1,754	Number 58,369 46,492 1,334 329 7,827 171 894 1,322 2,473 2,473 0wner 88,369 11,785 20,378 10,298 9,714 3,755 1,446	% of Occupie 60.2 62.2 37.5 40.2 69.4 41.7 27.8 44.9 33.7 Occupied Units % of Occupie 60.2 47.9 65.1 62.3 67.7 62.4 60.6
Total White Alone Black/African American Alone American Indian/Alaska Native Asian Alone Pacific Islander Alone Other Race Alone Two or More Races Hispanic Origin Census 2010 Occupied Housing Units by Size and Home Owners Total 1-Person 2-Person 3-Person 3-Person 5-Person 6-Person 7+ Person	Occupied Units 96,963 74,735 3,557 818 11,285 410 3,213 2,945 7,344 ship Occupied Units 96,963 24,615 31,310 16,527 14,356 6,014 2,387	Number 58,369 46,492 1,334 329 7,827 171 894 1,322 2,473 2,473 0wner 88,369 11,785 20,378 10,298 9,714 3,755 1,446	Occupied Units % of Occupie 60.2 62.2 37.5 40.2 69.4 41.7 27.8 44.9 33.7 Occupied Units % of Occupie 60.2 47.9 65.1 62.3 67.7 62.4 60.6 56.6

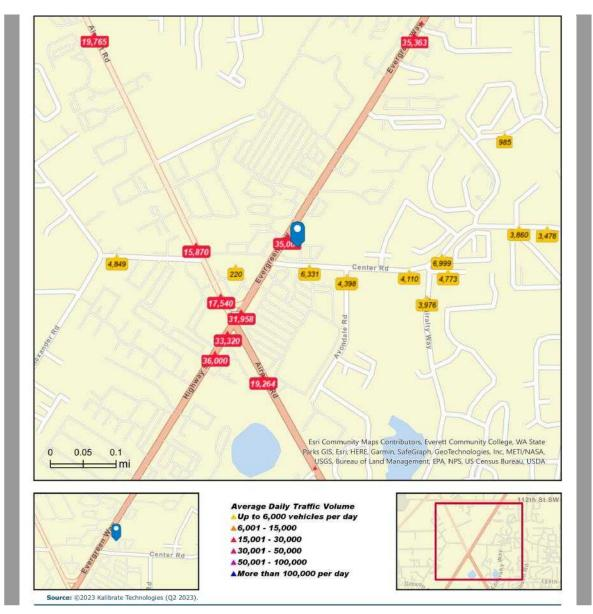
EVERETT RESTUARANT

1629 Center Road, Everett, WA, 98204

CENTURY 21 Commercial®, the CENTURY 21 Commercial Logo and C21 Commercial® are registered service marks owned by Century 21 Real Estate LLC. Century 21 Real Estate LLC fully supports the principles of the Fair Housing Act and Equal Opportunity Act. Each office is independently owned and operated.

CENTURY 21 COMMERCIAL. HOUSING PROFILE (RING: 5 MILE RADIUS) Page | 13

TRAFFIC COUNT MAP - CLOSE-UP



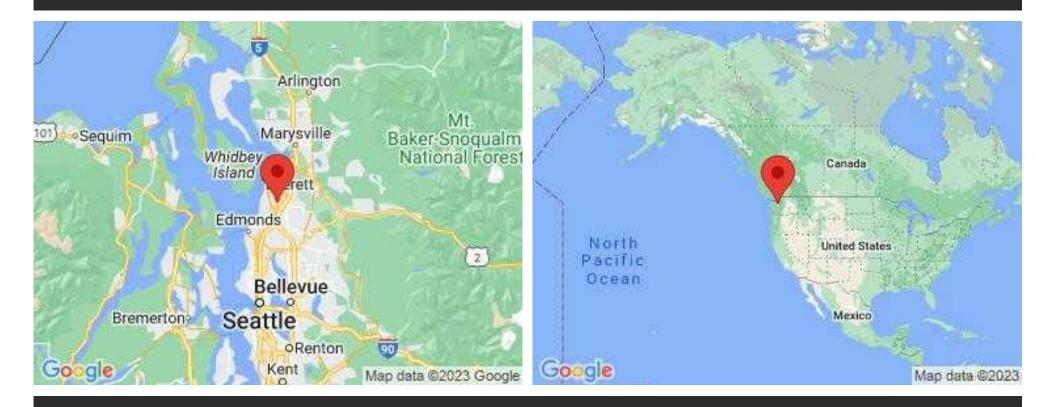
EVERETT RESTUARANT

1629 Center Road, Everett, WA, 98204

CENTURY 21 Commercial®, the CENTURY 21 Commercial Logo and C21 Commercial® are registered service marks owned by Century 21 Real Estate LLC. Century 21 Real Estate LLC fully supports the principles of the Fair Housing Act and Equal Opportunity Act. Each office is independently owned and operated.

CENTURY 21 COMMERCIAL. TRAFFIC COUNT MAP - CLOSE-UP Page 14

AREA LOCATION MAP



EVERETT RESTUARANT

1629 Center Road, Everett, WA, 98204

CENTURY 21 Commercial®, the CENTURY 21 Commercial Logo and C21 Commercial® are registered service marks owned by Century 21 Real Estate LLC. Century 21 Real Estate LLC fully supports the principles of the Fair Housing Act and Equal Opportunity Act. Each office is independently owned and operated.

CENTURY 21 COMMERCIAL

AERIAL ANNOTATION MAP




EVERETT RESTUARANT 1629 Center Road, Everett, WA, 98204

CENTURY 21 Commercial®, the CENTURY 21 Commercial Logo and C21 Commercial® are registered service marks owned by Century 21 Real Estate LLC. Century 21 Real Estate LLC fully supports the principles of the Fair Housing Act and Equal Opportunity Act. Each office is independently owned and operated.

CENTURY 21 COMMERCIAL





Floyd Taylor

Floyd Taylor is a strong professional commercial real estate broker. He has great experience in conducting all aspects of the Real Estate transaction. He has sold and leased properties throughout the greater northwest during his years at Century 21 North Homes Realty Commercial department. He has used his skills at marketing and negotiating to the benefit of his commercial clients – buyers, sellers and property owners.

He is a graduate of the University of Puget Sound with a degree in business, marketing, economics, and journalism. He has experience negotiating and managing multibillion-dollar contracts with aerospace business partners around the world internationally. Lastly Floyd is a proud father of two sons & a daughter and seven grandchildren.



Floyd Taylor, Commercial Broker Phone: 2062762096

Email: floyd.taylor5@gmail.com License: 78739

CENTURY 21 COMMERCIAL.

NTACT

CENTURY 21 Commercial®, the CENTURY 21 Commercial Logo and C21 Commercial® are registered service marks owned by Century 21 Real Estate LLC. Century 21 Real Estate LLC fully supports the principles of the Fair Housing Act and Equal Opportunity Act. Each office is independently owned and operated.

©Copyright 2011-2023 CRE Tech, Inc. All Rights Reserved.





10025 19th Ave SE Everett, WA 98208 United States

EVERETT RESTUARANT

1629 Center Road Everett, WA 98204